

### TYPE II APPLICATION – LAND USE

File #:							
TYPES – PLEASE CHECK Design review Tentative Plan for Part	ONE:	Type II Majo	r Modification				
Tentative Plan for Sub		Variance Other: (Explain)					
		Other: (Expl					
APPLICANT INFORMA	TION:						
APPLICANT:				2			
ADDRESS:							
EMAIL ADDRESS:		PHONE:	MOBILE:	1			
OWNER (if different from above):			PHONE:				
ADDRESS:							
ENGINEER/SURVEYOR:			CONTACT:				
EMAIL ADDRESS:		PHONE:	MOBILE:				
GENERAL INFORMAT	ION:						
PROJECT LOCATION:			PROJECT VALUATIO	<u>2N:</u>			
PROJECT DESCRIPTION/US	SE:						
MAP/TAX LOT NO. (i.e.3200A	.B-400):	<u> </u>	SITE SIZE:	SQ. FT. 🗆 ACRE 🗆			
COMP PLAN DESIGNATION:			CURRENT ZONING:				
CURRENT USE:		54°					
SURROUNDING USES:							
NORTH:							
EAST:							
ATTACHED PROJECT							
General Checklist:   Fees		•		Owner Signature			
	1 Digital copy of comple	ete Application Packet	2 Hard copies of complete	Application Packet			
For detailed checklists, applic	able criteria for the writter	n response, and other requi	rements per application type	ə, turn to:			
•		Tentative Plat)					
	•						
Short-term R	ental		p. 22				
			<b>gon.gov or at 414 E First St.,</b> the Community Development L				
Tentative plans must substantially confo	rm to all standards, regulations, and p	procedures officially adopted by the City	of Newberg. All owners must sign the	application or submit letters of consent.			
			, and correct to the best of my knowle				
Applicant Signature	Date	Owner Signature	e Date				
Print Name		Print Name		7			
Newberg Community I	) evelopment • 414 F Firs	t Street. Newberg OR 971	132 • 503-537-1240 • plann	ing@newbergoregon gov			
The woong community I				Belle i del Belegoli. gov			

Type II Variance request Project location : 703 N Main st. Newberg, OR 97132 Owners: Kate Menninger and Nathan McCoy

Prime : LM Nodine General Contracting OR CCB #189034 Contact information : Luke Nodine CEO (503)277-9000 Luke@LMNodine.com

### Introduction

**Kate Menninger and Nathan McCoy** (the "Owners"), through their general contractor LM Nodine General Contracting (CCB No. 189034) ("LM Nodine"), are applying for a Type II variance to NMC § 15.410.060(B) (and continue the alignment of and existing east sightlines to the driveway in question) to prevent or to lessen practical difficulties, maintain the safety provided by the existing mature laurel hedge row (the "Hedge" as depicted on the Plot Plan), and avoid unnecessary physical hardships associated with the renovation of their personal residence located at **703 N. Main Street, Newberg, Oregon** (the "Property") (*see* Property Plot Plan) and reconstruction of the dilapidated (and structurally failing) garage (the "Project"). The objective of the Project is to (1) improve safety and use of the garage, (2) move the Owners' vehicles further north away from the roadway and allow a turnaround (improving their safety in entering the roadway), and (3) to maintain safety to the residential structure and yard by protecting against impacts from traffic accidents on the adjacent roadway (the importance of which was made abundantly clear when the Hedge deflected a drunk driver who failed to navigate the bend in Oregon Route 240 ("OR 240") immediately in front of the home protecting the house and yard).

Specifically, at issue is the vision clearance at the curvature in OR 240 (created where the state highway transitions from North Main Street to West Illinois Street—*see* Diagram 1) (the "Curve") (and the impacts of traffic from those roads and East Illinois Street on the Property). The Property contains a current legal non-conformity of the vision clearance at the Curve caused by an old growth laurel hedge row that provides a noise barrier and privacy screen for use of the personal single-family residence on a busy intersection. The Hedge long predates the highway improvements (and the current visibility code), is healthy, and provides a physical and sonic barrier from the roadway. Moreover, the Property has been previously renovated over the years with the vision clearance nonconformity and accepted by the City. Given the heavy traffic on Main and Illinois streets, notable accidents, and existing traffic safety concerns (currently being studied by the City (*see* Diagram 2), the Property would be substantially devalued as a residence, be substantially less safe for residential use, and create an undue hardship on the Owners.

### Statement of Precise Nature of the Variance Requested

The Owners seek a variance from a literal interpretation of NMC § 15.410.060(B), which would result in practical difficulties, unnecessary hardship, and expose the Owners, their family, and the Property to hazards presented by traffic on the Curve. As part of the Project, the Owners propose to enhance the visibility to the west of the driveway by limbing the vegetation at the southwest corner of the driveway between 2 and 9 feet. The Owners contend that visibility to the east of the driveway is within the current code because of the sightlines of the curvature of OR 240 (*see* Photographs 523, 533, 547 and 709 as referenced on the plot plan). Nonetheless, even if the east sightlines are not within the current code requirements, a variance is appropriate because of the protection provided by the Hedge, the substantial safety concerns posed by the history of traffic accidents on the Curve, and the existing accepted non-conforming use. The applied for Type II Variance for the Property should be granted.

### Variance Criteria

### A. That strict or literal interpretation and enforcement of the specified regulation would result in practical difficulty or unnecessary physical hardship inconsistent with the objectives of this code.

As noted in the introduction, a literal interpretation of NMC § 15.410.060(B) to the east of the driveway is inappropriate and would create a substantial hazard, thus creating an unnecessary hardship. Trimming or removing the Hedge to meet 25' vision triangles to the east of the driveway entrance would cause a safety concern. The City acknowledges that the Curve and associated intersection is a dangerous location. Moreover, the Oregon Department of Transportation is studying the traffic and accident-prone nature of this location. The Hedge provides a critical barrier to protect the Property, its residents (including children) from vehicles inadvertently leaving the roadway (as was recently exactly the case with the drunk driver that veered off the road and destroyed one of the Owners' automobiles but where the Hedge deflected that car protecting the other vehicle and the house itself).

Additionally, removing or trimming the Hedge would substantially decrease the livability of the Property. The Owners' home is located on a very busy roadway in town. OR 240 combines traffic from Main and Illinois Streets just north of downtown. The Hedge provides a much-needed sound and visual barrier from all traffic and travelers passing the home allowing and preserving for privacy and comfort to the Owners.

A literal interpretation of the 25' vision triangle to the east of the Property driveway would be inappropriate. A literal application of the code assumes that Illinois Street is a straight east-west road. This is incorrect. The actual travel lane of OR 240 is a curve, which the City's diagram makes clear. The drivers of vehicles traveling west on OR 240 can readily see vehicles entering from the Property driveway. Moreover, drivers in vehicles entering OR 240 can readily see west-bound oncoming vehicles traveling on OR 240.

## B. That there are exceptional or extraordinary circumstances or conditions applicable to the property involved or to the intended use of the property which do not apply generally to other properties classified in the same zoning district.

The Property is a residential home on a busy corner where OR 240 curves from Main Street to Illinois Street. The Hedge protects the home and its inhabitants from dangers posed by the failure of drivers to negotiate the Curve and from the noise created by automobiles and, especially, heavy truck traffic breaking and accelerating coming into and out of the Curve.

Moreover, the residence long predated the highway designation and imposition of the Code restriction. This home was built in 1904 long before OR 240 was designated in 1956, which subjected the home to a substantially increased volume of traffic. Prior owners of the Property had the excellent forethought decades ago to plant the Hedge to protect the home's privacy and provide a sound barrier for generations to come. It would be inequitable to subject this Property to a literal and strict application of NMC § 15.410.060(B) because of its unique situation that simply does not apply to the majority of other parcels in the zoning district.

## C. That strict or literal interpretation and enforcement of the specified regulation would deprive the applicant of privileges enjoyed by the owners of other properties classified in the same zoning district.

Strict application of NMC § 15.410.060(B) would deprive the Owners of the benefits they currently have and that neighboring residential homeowners have. The neighborhood is a beautiful older residential area. Other homes, including immediate neighbors to the Property, enjoy the relative quiet and tranquility of the area. The Hedge protects and shields the Property giving the Owners the benefits enjoyed by their neighbors. Removal or reduction of the Hedge would, therefore, uniquely harm the Owners relative to their immediate neighbors by depriving those very benefits.

### D. That the granting of the variance will not constitute a grant of special privilege inconsistent with the limitations on other properties classified in the same zoning district.

Allowing the Hedge to remain does not create a special privilege to the Property or Owners. It is an existing condition that has been instrumental to the occupancy of the Property for decades. The existence of the Hedge is also an accepted non-conforming use of the Property, just like the myriad of other prior and non-conforming uses that exist across the older parts of the City.

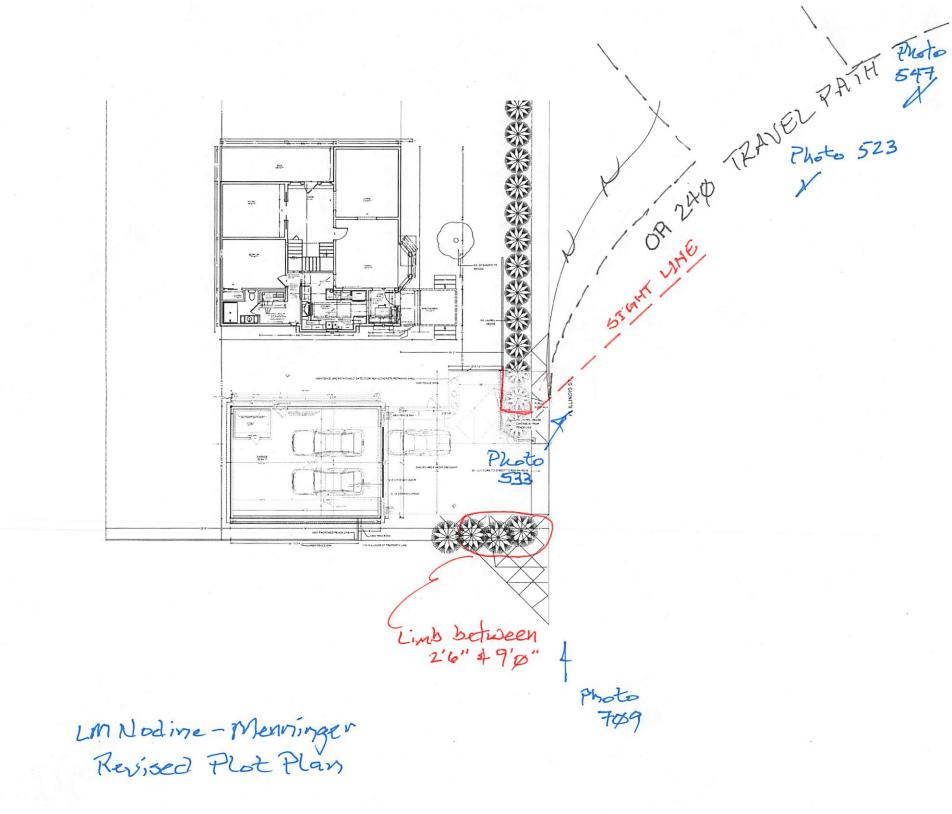
### *E.* That the granting of the variance will not be detrimental to the public health, safety or welfare or materially injurious to properties or improvements in the vicinity.

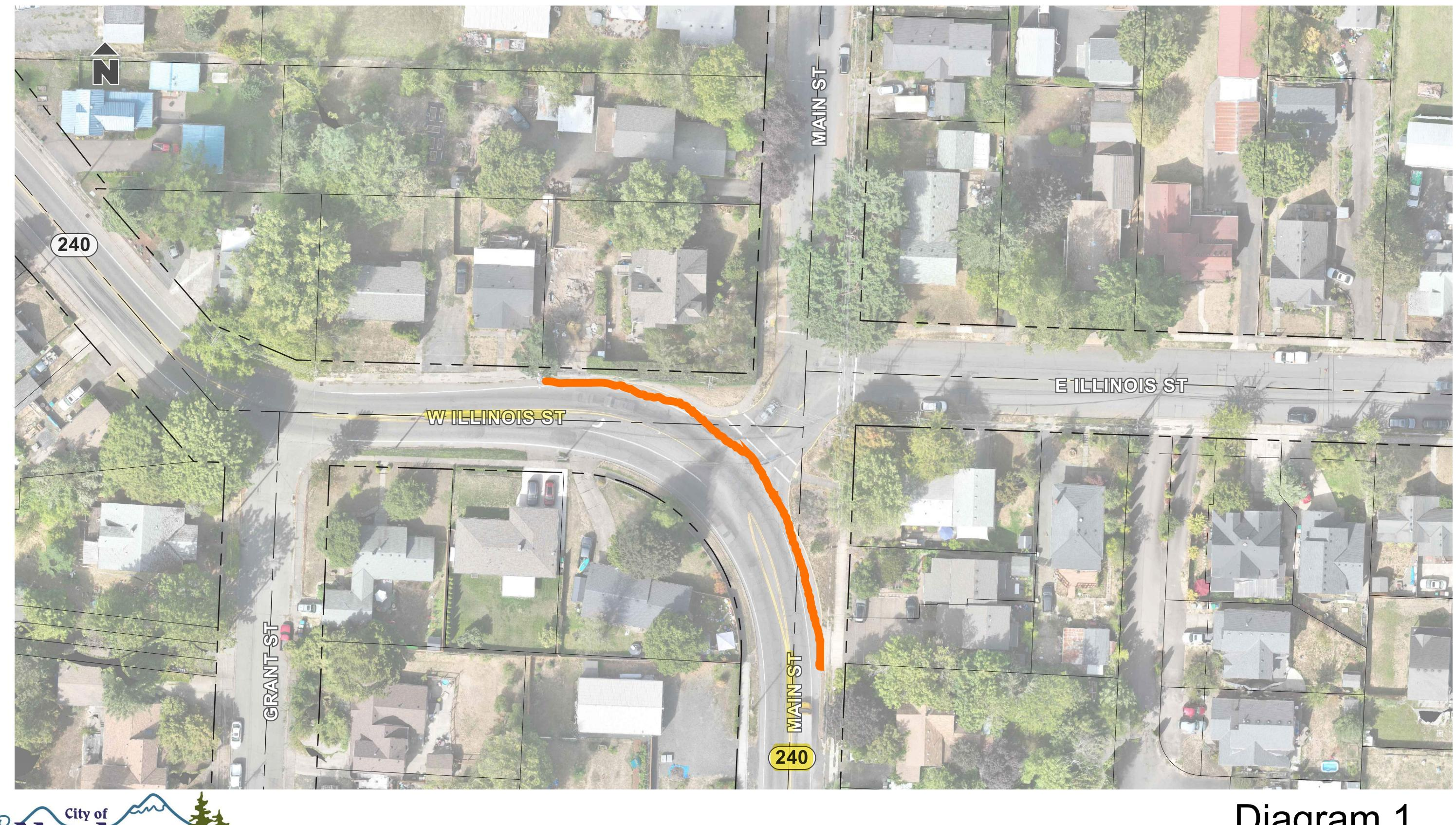
A granting of the requested variance will have no negative effect on other Properties in the vicinity. The sightlines to the east of the Property driveway will be maintained exactly as they have been for a half century. Thus, there is no change whatsoever in that direction. Additionally, the Owners will trim the vegetation to the west of the Property driveway, thus improving the sightlines in that direction. Finally, the Hedge beautifies the roadway for all, and any removal would be a detriment to the community at large.


Have you met the criteria for a variance? Use these questions to help you determine whether your application meets the above criteria.

- 1) What code requirement and code section applies to the proposed variance (i.e. setback, lot coverage,height,etc.) **15.410.060 Vision clearance setback**
- 2) What is the reason for the Variance **To maintain safety, privacy and sound mitigation** to the home from the major thoroughfare it neighbors by retaining all of the hedges at the perimeter of the home that borders the roads/streets. Hedges that were established decades ago.
- 3) What difficulty or hardship would result from complying with the standard in the code. By creating the vision clearance triangle, we would be eliminating nearly half of established hedges on the South side of the property which provides safety, privacy and sound mitigation to the property which provides an unquantifiable value to the home.
- 4) How is your situation unique or exceptional and how is this different from other properties that have the same zoning (i.e. unusual lot shape, steep topography, stream on the property, etc.) The home is located at a busy intersection with North bound traffic on Main headed for the south side of the home, East Bound traffic from OR 240 headed for the West side of the home and West bound traffic from Illinois headed at the East side of the home. The hedges around this property are integral to the safety, privacy, beauty and comfort of this property. The hedges provide sound mitigation from all of the aforementioned roads. LM Nodine has explored all options for this property. This property does not have the luxury of many options for a driveway or off street parking given the lots size, shape and location that would maintain the safety, privacy and sound mitigation for the home. The owners do not want to cut down the hedge at any cost.

- 5) What type of impacts would granting the variance have on the neighboring properties? As far as most of the neighboring properties are concerned, it would remain status quo as it has for the past few decades. The neighbor to the west will enjoy knowing the old garage is not going to fall onto their parking space. They will lose some of their privacy when the trees on the SW corner are pruned to meet the vision triangle but have also stated they are okay with this to my client. The hedge would remain beautifying the corner of W. Illinois/240 and Main while providing value to the home owners. The variance would allow my client to construct a new garage on the property while retaining their hedge increasing property values for the home as well as surrounding properties. Additionally it would relieve street parking on Main st. for 703 N Main st. allowing the owners to park their vehicles in a safe and structurally sound garage off street.
- 6) Are you aware of any concerns previously voiced by the neighbors and if so what are they? None to my knowledge. This home is well maintained and cared for. The owners have cordial relationships with their immediate neighbors. My comment in question 5 regarding a safe parking space for the neighbor is a personal observation I made while evaluating the garage for replacement.
- 7) What can you offer to minimize or mitigate the requested variance (i.e. Landscaping, screening, public improvements, etc.) The current design for the replacement garage integrates a hammerhead style turnaround. My client is more than happy to include a convex traffic mirror to a power pole or tree on the South West corner of the property and is willing to trim, prune or remove the trees located at this corner to meet the 2'6" 9' pruning requirements thus alleviating the 25' vision clearance on the SW corner of the property.







# **Project Area**



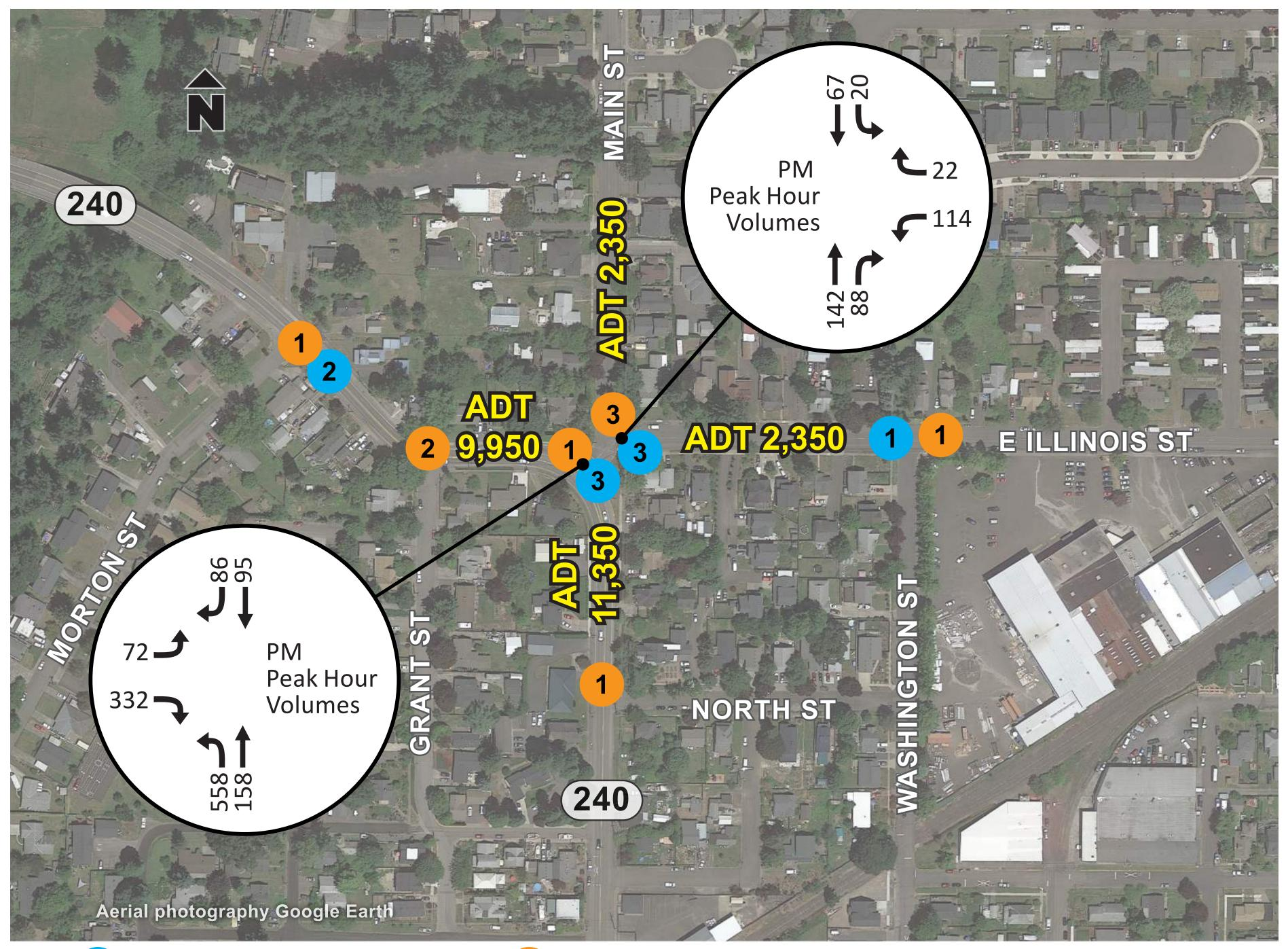
# Diagram 1 North Main at Illinois Intersection Study

# **Crash and Volume Data**

		Crash Type					Severity			
Intersection	Rear- End	Fixed Object	Turning	Side Swipe	Angle	Other	Total	PDO*	Injury	Unknown
Main Street / HWY 240	-	-	1	-	-	-	1	1	-	-
Main Street / Illinois Street	1	1	2	-	1	1	6	3	3	-
Washington Street / Illinois Street	-	1	-	-	-	-	1	_	1	-
HWY 240 / E North Street	-	_	_	_	-	-	0	_	-	-
Segment										
Main Street (Columbia Drive to Illinois Street)	-	-	-	1	-	-	1	-	1	_
HWY 240 (Morton Street to E North Street)	6	2	-	_	_	-	8	4	4	_

Illinois Street (Main Street to College Street)	-	-	1	_	-	-	1	1	_	_
Total	7	4	4	1	1	1	18	9	9	-


\*PDO = Property Damage Only



**#** Property Damage Only



# Diagram 2



### North Main at Illinois Intersection Study









First American Title Insurance Company



First American Title™

775 NE Evans Street McMinnville, OR 97128 Phn - (503)376-7363 Fax - (866)800-7294

### YAMHILL COUNTY TITLE UNIT

FAX (866)800-7294

Title Officer: Clayton Carter (503)376-7363 ctcarter@firstam.com

#### LOT BOOK SERVICE

LM Nodine General Contractor 9825 NE Hillview Court Newberg, OR 97132 Order No.: 1039-4109167 October 10, 2023

Attn: Luke Nodie Phone No.: (503)277-9000 - Fax No.: Email: luke@Imnodine.com

Re: na

Fee: \$350.00

We have searched our Tract Indices as to the following described property:

A PART OF THE NORTH HALF OF THE DONATION LAND CLAIM OF JOHN H. HESS AND WIFE, NOTIFICATION NO. 1419, CLAIM NOS. 39 AND 60 IN TOWNSHIP 3 SOUTH OF RANGES 2 AND 3 WEST OF THE WILLAMETTE MERIDIAN, IN YAMHILL COUNTY, OREGON AND SAID PART BEING MORE PARTICULARLY DESCRIBED AS FOLLOWS:

BEGINNING AT THE NORTHEAST CORNER OF THAT CERTAIN TRACT OF LAND CONVEYED BY ELIJAH HUTCHENS AND WIFE TO WILLIAM P. RUDDICK AND DAVID J. WOOD, BY DEED RECORDED FEBRUARY 16, 1881 IN BOOK "U" AT PAGE 3, DEED RECORDS; THENCE NORTH 96.5 FEET; THENCE WEST 150 FEET; THENCE SOUTH 96.5 FEET; AND THENCE EAST 150 FEET TO THE PLACE OF BEGINNING.

NOTE: THIS LEGAL DESCRIPTION WAS CREATED PRIOR TO JANUARY 01, 2008.

and as of September 28, 2023 at 8:00 a.m.

We find that the last deed of record runs to

Nathaniel K. McCoy and Kathryn L. Menninger, as tenants by the entirety

We find the following apparent encumbrances within ten (10) years prior to the effective date hereof:

- 1. The rights of the public in and to that portion of the premises herein described lying within the limits of streets, roads and highways.
- 2. Deed of Trust and the terms and conditions thereof. Grantor/Trustor: Nathaniel K McCov and Kathryn L Menninger as tenants by the

entirety	che
Grantee/Beneficiary: Mortgage Electronic Registration Systems, Inc., MERS solely nominee for Guild Mortgage Company, its successors and as	
Trustee: Clear Recon Corp	
Amount: \$322,000.00	
Recorded: March 27, 2020	
Recording Information: Instrument No. 202004989, Deed and Mortgage Records	

Deed of Trust and the terms and conditions thereof.
 Grantor/Trustor: Nathaniel K. McCoy and Kathryn L. Menninger, as tenants by the entirety
 Grantee/Beneficiary: Umpqua Bank
 Trustee: First American Title Insurance Co
 Amount: \$249,600.00
 Recorded: July 31, 2023
 Recording Information: Instrument No. 202307059, Deed and Mortgage Records

**Note:** This Deed of Trust contains Line of Credit privileges. If the current balance owing on said obligation is to be paid in full in the forthcoming transaction, confirmation should be made that the beneficiary will issue a proper request for full reconveyance.

We have also searched our General Index for Judgments and State and Federal Liens against the Grantee(s) named above and find:

#### NONE

We find the following unpaid taxes and city liens:

1. Taxes for the year 2023-2024

Tax Amount Unpaid Balance:	\$ 3,349.74 \$3,349.74,	plus interest and penalties, if any
Code No.: Map & Tax Lot No.: Property ID No.:	29.0 R3218DC 13000 42634	

2. City liens, if any, of the City of Newberg.

THIS IS NOT a title report since no examination has been made of the title to the above described property. Our search for apparent encumbrances was limited to our Tract Indices, and therefore above listings do not include additional matters which might have been disclosed by an examination of the record title. We assume no liability in connection with this Lot Book Service and will not be responsible for errors or omissions therein. The charge for this service will not include supplemental reports, rechecks or other services.

GRANTOR: Sue Lampson GRANTEE: Nathaniel K. McCoy and Kathryn L. Menninger

SEND TAX STATEMENTS TO: Nathaniel K. McCoy and Kathryn L. Menninger 703 N Main Street Newberg, OR 97132 AFTER RECORDING RETURN TO: Nathaniel K. McCoy and Kathryn L. Menninger 703 N Main Street Newberg, OR 97132

Escrow No: 471815042768-TTMIDWIL16

		County Off	ficial Rec	ords	2015	13360
	DMR-DD	MR				
	Stn=4 M	ILLSA		08/24/2	2015 12:4	3:27 PM
	1Pgs \$	5.00 \$11.0	00 \$5.00	\$20.00		\$41.00
	I, Brian V that the in records.	an Bergen, C Istrument id	County Clei lentified he	rk for Yamhi rein was reo	ill County, Oreg corded in the Ci	ion, certify lerk
SP	records.	Brian	ı Van Bei	gen - Cou	unty Clerk	

#### STATUTORY WARRANTY DEED

Sue Lampson, also known as Sue Ellen Lampson, Grantor, conveys and warrants to Nathaniel K. McCoy and Kathryn L. Menninger, \* Grantee, the following described real property, free and clear of encumbrances except as specifically set forth below, situated in the County of Yamhill, State of Oregon:

A part of the North Half of the Donation Land Claim of John H. Hess and wife, Notification No. 1419, Claim Nos. 39 and 60 in Township 3 South, Ranges 2 and 3 West of the Willamette Meridian in Yamhill County, Oregon, and said part being more particularly described as follows:

BEGINNING at the Northeast corner of that certain tract of land conveyed by Elijah Hutchens and wife to William P. Ruddick and David J. Wood, by Deed recorded February 16, 1881 in Book "U" at Page 3, Deed Records; thence North 96.5 feet; thence West 150 feet; thence South 96.5 feet; thence East 150 feet to the Point of Beginning.

THE TRUE AND ACTUAL CONSIDERATION FOR THIS CONVEYANCE IS \$381,650.00. (See ORS 93.030) \*as tenants by the entirety,

#### Subject to and excepting:

CCRs, reservations, set back lines, power of special districts and easements of record. 2015/2016 Taxes a lien, but not yet payable.

BEFORE SIGNING OR ACCEPTING THIS INSTRUMENT, THE PERSON TRANSFERRING FEE TITLE SHOULD INQUIRE ABOUT THE PERSON'S RIGHTS, IF ANY, UNDER ORS 195.300, 195.301 AND 195.305 TO 195.336 AND SECTIONS 5 TO 11, CHAPTER 424, OREGON LAWS 2007, SECTIONS 2 TO 9 AND 17, CHAPTER 855, OREGON LAWS 2009, AND SECTIONS 2 TO 7, CHAPTER 8, OREGON LAWS 2010. THIS INSTRUMENT DOES NOT ALLOW USE OF THE PROPERTY DESCRIBED IN THIS INSTRUMENT IN VIOLATION OF APPLICABLE LAND USE I AWS AND REGULATIONS. BEFORE SIGNING OR ACCEPTING THIS INSTRUMENT, THE PERSON ACQUIRING FEE TITLE TO THE PROPERTY SHOULD CHECK WITH THE APPROPRIATE CITY OR COUNTY PLANNING DEPARTMENT TO VERIFY THAT THE UNIT OF LAND BEING TRANSFERRED IS A LAWFULLY ESTABLISHED LOT OR PARCEL, AS DEFINED IN ORS 92.010 OR 215.010, TO VERIFY THE APPROVED USES OF THE LOT OR PARCEL, TO DETERMINE ANY LIMITS ON LAWSUITS AGAINST FARMING OR FOREST PRACTICES, AS DEFINED IN ORS 30.930, AND TO INQUIRE ABOUT THE RIGHTS OF NEIGHBORING PROPERTY OWNERS, IF ANY, UNDER ORS 195.301 AND 195.305 TO 195.336 AND SECTIONS 5 TO 11, CHAPTER 424, OREGON LAWS 2007, SECTIONS 2 TO 9 AND 17, CHAPTER 855, OREGON LAWS 2009, AND SECTIONS 2 TO 7, CHAPTER 8, OREGON LAWS 2010.

DATED: August 20, 2015

Lampson

Notary Public - State of Oregon

State of OREGON 11 pamas COUNTY of

This instrument was acknowledged before me on  $\_\mathcal{U}$ Sge Lampson ,

My commission expires: 471815042768-TTMIDWIL16 Deed (Warranty-Statutory)



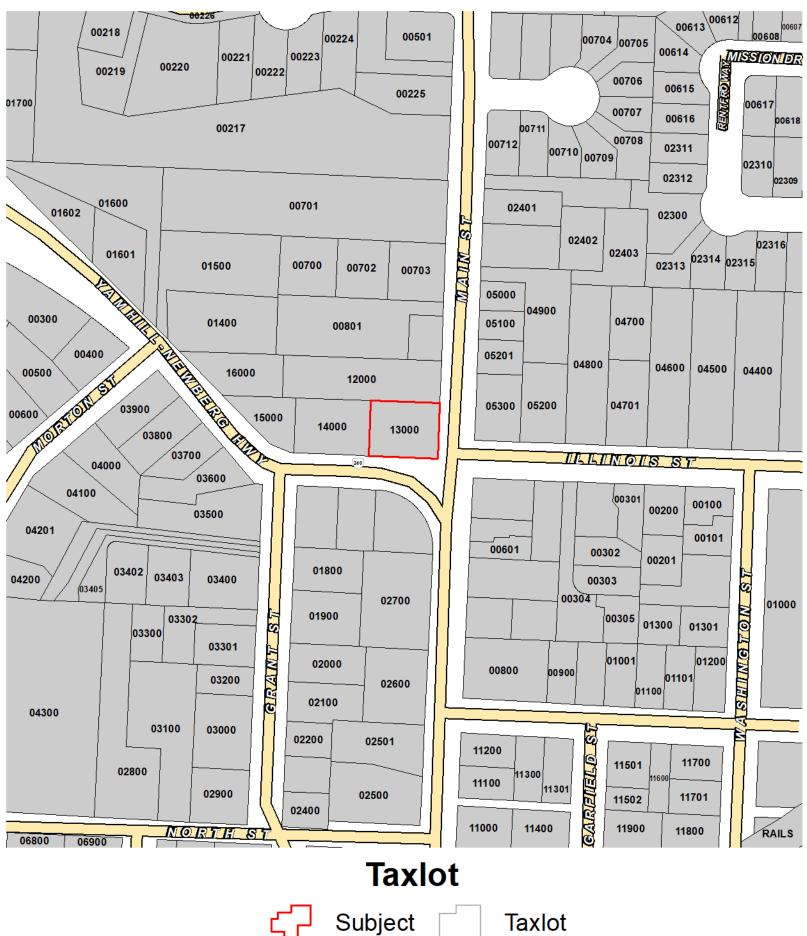


#### **Illegal Restrictive Covenants**

Please be advised that any provision contained in this document, or in a document that is attached, linked, or referenced in this document, that under applicable law illegally discriminates against a class of individuals based upon personal characteristics such as race, color, religion, sex, sexual orientation, gender identity, familial status, disability, national origin, or any other legally protected class, is illegal and unenforceable by law.



R3218DC 13000 703 N Main St Newberg, OR 97132



### WE WANT YOUR COMMENTS ON A PROPOSED NEW DEVELOPMENT IN YOUR NEIGHBORHOOD

A property owner in your neighborhood submitted an application to the city of Newberg for a variance to code section 15.410.060 Vision clearance setback code. This request is with concerns to the visibility required by the city for the home owners when leaving the driveway at the property located at 703 N Main st. The homeowners at this address are requesting a building permit to reconstruct their garage that is accessed from the W. Illinois st./ OR 240 side of the home. The city is stating that the hedge to the East of the driveway impedes visibility and must be trimmed down to 30" tall approximately 25' back from the eastern edge of the driveway eliminating the property owner's privacy and natural noise barrier. You're invited to take part in the city's review of this project by sending in your written comments. For more details about giving comments, Please see the back of this sheet.

The project would include the construction of a new detached garage that will replace the dilapidated garage structure and move it within the appropriate setbacks of the property.

APPLICANT: LM Nodine General Contracting OR CCB#189034

TELEPHONE: (503)277-9000

PROPERTY OWNER: Nathan McCoy and Kate Menninger

LOCATION: 703 N Main st. Newberg, OR 97132



TAX LOT NUMBER:3.2.18CA-13000

We are mailing you information about this project because you own land within 500 feet of the proposed new project. We invite you to send any written comments for or against the proposal within the 14 days from the date this notice is mailed.

If you mail your comments to the city, Please put the following information on the outside of the envelope.

Written comments: File No. **ADD FILE NUMBER HERE** City of Newberg Community Development Department PO BOX 970 Newberg, OR 97132

You can look over all of the information about this project or drop comments off at the City of Newberg City hall, 414 E. First st. You can also buy copies of the information for the cost of .25 cents a page. If you have any questions about the project, you can call the Newberg planning division at (503)537-1240

All written comments must be turned in by 4:30 p.m. on **NEED TO ENTER DATE HERE** 

Any issue which might be raised in an appeal of this case to the Land Use Board of Appeals (LUBA) must be submitted to the city in writing before this date. You must include enough detail to enable the decision maker an opportunity to respond. The applicable criteria used to make a decision on this application for variance approval is found in the Newberg Development Code 15.215.040.

The Community Development Director will make a decision at the end of a 14- day comment period. If you send in written comments about this project, you will be sent information about any decision made by the city relating to this project.

Date Mailed: NEED TO ENTER DATE HERE

# Land Use Notice

## FILE #

**PROPOSAL:** Alter driveway to include a T turn around for forward egress of the driveway. Relocate and construct a new garage structure to allow for safer off street parking. Poor new driveway.

## FOR FURTHER INFORMATION, CONTACT:

City of Newberg Community Development Department 414 E First Street Phone: 503-537-1240

Address Number	Street information	Talot ID
	E Illinois St. Newberg, OR 97132	3.2.18DC-00500
	E Illinois St. Newberg, OR 97132	3.2.18DB-05300
	E Illinois St. Newberg, OR 97132	3.2.18DC-00400
	E Illinois St. Newberg, OR 97132	3.2.18DB-05200
	E Illinois St. Newberg, OR 97132	3.2.18DB-04500
	E Illinois St. Newberg, OR 97132	3.2.18DC-00304
	E Illinois St. Newberg, OR 97132	3.2.18DC-00305
	E Illinois St. Newberg, OR 97132	3.2.18DC-00303
	E Illinois St. Newberg, OR 97132	3.2.18DC-00302
	E Illinois St. Newberg, OR 97132	3.2.18DC-00300
	E Illinois St. Newberg, OR 97132	3.2.18DC-00301
	E Illinois St. Newberg, OR 97132	3.2.18DB-04701
	E Illinois St. Newberg, OR 97132	3.2.18DC-00200
	E Illinois St. Newberg, OR 97132	3.2.18DB-00100
	E Illinois St. Newberg, OR 97132	3.2.18DC-04500
	E Illinois St. Newberg, OR 97132	3.2.18DC-00201
209	E Illinois St. Newberg, OR 97132	3.2.18DB-04500
110	W Illinois st. Newberg, OR 97132	3.2.18DC-01500
	W Illinois st. Newberg, OR 97132	3.2.18DC-01600
113	W Illinois st. Newberg, OR 97132	3.2.18CA-14000
116	W Illinois st. Newberg, OR 97132	3.2.18DC-01700
117	W Illinois st. Newberg, OR 97132	3.2.18CA-1400
121	W Illinois st. Newberg, OR 97132	3.2.18CA-15000
204	W Illinois st. Newberg, OR 97132	3.2.18DC-03000
208	W Illinois st. Newberg, OR 97132	3.2.18DC-03700
211	W Illinois st. Newberg, OR 97132	3.2.18CA-16000
212	W Illinois st. Newberg, OR 97132	3.2.18DC-03500
215	W Illinois st. Newberg, OR 97132	3.2.18CA-01400
217	W Illinois st. Newberg, OR 97132	3.2.18CA-01500
301	W Illinois st. Newberg, OR 97132	3.2.18CA-01600
304	W Illinois st. Newberg, OR 97132	3.2.18CD-00400
305	W Illinois st. Newberg, OR 97132	3.2.18CA-01601
314	W Illinois st. Newberg, OR 97132	3.2.18CD-00300
500	N Main st. Newberg, OR 97132	3.2.18DC-11200
602	N Main st. Newberg, OR 97132	3.2.18DC-00500
608	N Main st. Newberg, OR 97132	3.2.18DC-00700
611	N Main st. Newberg, OR 97132	3.2.18DC-02501
612	N Main st. Newberg, OR 97132	3.2.18DC-00701
614	N Main st. Newberg, OR 97132	3.2.18DC-00501
616	N Main st. Newberg, OR 97132	3.2.18DC-00600

		N Main st. Newberg, OR 97132	3.2.18DC-02700
		N Main st. Newberg, OR 97132	3.2.18CA-13000
	707	N Main st. Newberg, OR 97132	3.2.18CA-12000
	713	N Main st. Newberg, OR 97132	3.2.18CA-00500
713#2		N Main st. Newberg, OR 97132	3.2.18CA-00501
	714	N Main st. Newberg, OR 97132	3.2.18DB-05201
	715	N Main st. Newberg, OR 97132	3.2.18CA-05100
	716	N Main st. Newberg, OR 97132	3.2.18DB-05100
	719	N Main st. Newberg, OR 97132	3.2.18CA-00703
	720	N Main st. Newberg, OR 97132	3.2.18DB-05000
	721	N Main st. Newberg, OR 97132	3.2.18CA-00702
	724	N Main st. Newberg, OR 97132	3.2.18DB-02403
	725	N Main st. Newberg, OR 97132	3.2.18CA-00700
	726	N Main st. Newberg, OR 97132	3.2.18DB-02402
	728	N Main st. Newberg, OR 97132	3.2.18DB-02500
	730	N Main st. Newberg, OR 97132	3.2.18DB-02500
	740	N Main st. Newberg, OR 97132	3.2.18DB-02401
	760	N Main st. Newberg, OR 97132	3.2.18DB-00700
	905	N Main st. Newberg, OR 97132	3.2.18CA-00225
	116	N Grant st. Newberg, OR 97132	3.2.18DC-01700
	605	N Grant st. Newberg, OR 97132	3.2.18DC-03001
	608	N Grant st. Newberg, OR 97132	3.2.18DC-02200
	614	N Grant st. Newberg, OR 97132	3.2.18DC-02100
	616	N Grant st. Newberg, OR 97132	3.2.18DC-02000
	617	N Grant st. Newberg, OR 97132	3.2.18DC-02500
	621	N Grant st. Newberg, OR 97132	3.2.18DC-03301
	622	N Grant st. Newberg, OR 97132	3.2.18DC-01900
	626	N Grant st. Newberg, OR 97132	3.2.18DC-01500
	627	N Grant st. Newberg, OR 97132	3.2.18DC-03400
	629	N Grant st. Newberg, OR 97132	3.2.18DC-03403
	631	N Grant st. Newberg, OR 97132	3.2.18DC-03402
	633	N Grant st. Newberg, OR 97132	3.2.18DC-03405
		N Grant st. Newberg, OR 97132	3.2.18DC-03404
	110	E North st. Newberg, OR 97132	3.2.18DC-11300
		E North st. Newberg, OR 97132	3.2.18DC-00900
		E North st. Newberg, OR 97132	3.2.18DC-01000
		E North st. Newberg, OR 97132	3.2.18DC-01001
		E North st. Newberg, OR 97132	3.2.18DC-01100
		E North st. Newberg, OR 97132	3.2.18DC-11200

	605	N Washington St. Newberg, OR 97132	3.2.18DC-01300
	609	N Washington St. Newberg, OR 97132	3.2.18DC-01301
	613	N Washington St. Newberg, OR 97132	3.2.18DC-01400
	625	N Washington St. Newberg, OR 97132	3.2.18DC-00101
	640	N Morton St. Newberg, OR 97132	3.2.18DC-04100
	644	N Morton St. Newberg, OR 97132	3.2.18DC-04000
	647	N Morton St. Newberg, OR 97132	3.2.18CD-00400
647A		N Morton St. Newberg, OR 97132	3.2.18CD-00400
647B		N Morton St. Newberg, OR 97132	3.2.18CD-00401
	648	N Morton St. Newberg, OR 97132	3.2.18CD-03900
	104	Clifford Ct. Newberg, OR 97132	3.2.18DB-00712
	110	Clifford Ct. Newberg, OR 97132	3.2.18DB-00711
	116	Clifford Ct. Newberg, OR 97132	3.2.18DB-00710
	120	Clifford Ct. Newberg, OR 97132	3.2.18DB-00709
	180	Mission Dr. Newberg OR 97132	3.2.18DB-02313
	190	Mission Dr. Newberg OR 97132	3.2.18DB-02314
	979	Mission Dr. Newberg OR 97132	3.2.18DB-02300